

#### India Meteorological Department (Ministry of Earth Sciences)

#### BULLETIN NO. 9 (ARB/01/2022)

#### TIME OF ISSUE: 0100 HOURS IST

DATED: 18.07.2022

FROM: INDIA METEOROLOGICAL DEPARTMENT (FAX NO. 24643965/24699216/24623220)

TO: CONTROL ROOM, NDM, MINISTRY OF HOME AFFAIRS (FAX.NO. 23093750) CONTROL ROOM NDMA (FAX.NO. 26701729) CABINET SECRETARIAT (FAX.NO.23012284, 23018638) PS TO HON'BLE MINISTER FOR S & T AND EARTH SCIENCES (FAX NO.23316745) SECRETARY, MOES (FAX NO. 24629777) H.Q. (INTEGRATED DEFENCE STAFF AND CDS) (FAX NO. 23005137/23005147) **DIRECTOR GENERAL, DOORDARSHAN (23385843)** DIRECTOR GENERAL, AIR (23421105, 23421219) **PIB MOES (FAX NO. 23389042)** UNI (FAX NO. 23355841) D.G. NATIONAL DISASTER RESPONSE FORCE (NDRF) (FAX NO. 26105912, 2436 3260) DIRECTOR, PUNCTUALITY, INDIAN RAILWAYS (FAX NO. 23388503) CHIEF SECRETARY, GUJARAT (FAX NO. 079-23250305) CHIEF SECRETARY, DAMAN & DIU (FAX NO. 0260-2230775) CHIEF SECRETARY, DADRA & NAGAR HAVELI (FAX NO. 0260-2645466) CHIEF SECRETARY, MAHARASHTRA (FAX NO. 022- 22028594) CHIEF SECRETARY, GOA (FAX NO. 0832-2415201) CHIEF SECRETARY, KARNATAKA (FAX NO. 080-22258913) CHIEF SECRETARY, KERALA (FAX NO. 0471-2327176) ADMINISTRATOR, LAKSHADWEEP ISLANDS (FAX NO. 0413-262184) CHIEF SECRETARY, TAMILNADU (FAX NO. 044-25672304)

### Sub: Depression over Northeast Arabian Sea

The depression over Northeast Arabian Sea off Saurashtra and Kutch coasts moved westwards during last 06 hours with a speed of 18 kmph and lay centered at 2330 hours IST of 17<sup>th</sup> July, 2022 over Northeast Arabian Sea near latitude 23.4°N and longitude 66.3°E, about 400 km west-northwest of Porbandar (Gujarat), 305 km west-northwest of Okha (Gujarat), 265 km west of Naliya (Gujarat) and 185 km south-southwest of Karachi (Pakistan).

It is very likely to move nearly westwards and weaken into a Well Marked Low Pressure Area during next 06 hours. Thereafter it would continue to move nearly westwards towards Oman coast as a Low Pressure Area across northwest Arabian Sea during subsequent 24 hours.

## Warnings:

### (i) Wind warning

- Squally weather with wind speed reaching 40-50 kmph gusting to 60 kmph very likely to prevail over northeast and northwest Arabian Sea during next 24 hours.
- Strong wind with speed reaching 40-50 kmph gusting to 60 kmph very likely to prevail over westcentral and adjoining southwest Arabian Sea during next 24 hours.

## (ii) Sea condition

Sea condition very likely to be rough to very rough over northeast & northwest Arabian Sea during next 24 hours.

## (iii) Fishermen Warning

Fishermen are advised not to venture into northeast and northwest Arabian Sea and westcentral & adjoining southwest Arabian Sea during next 24 hours.

The system is under continuous surveillance and the next message will be issued at 0830 hours IST of 18<sup>th</sup> July, 2022.

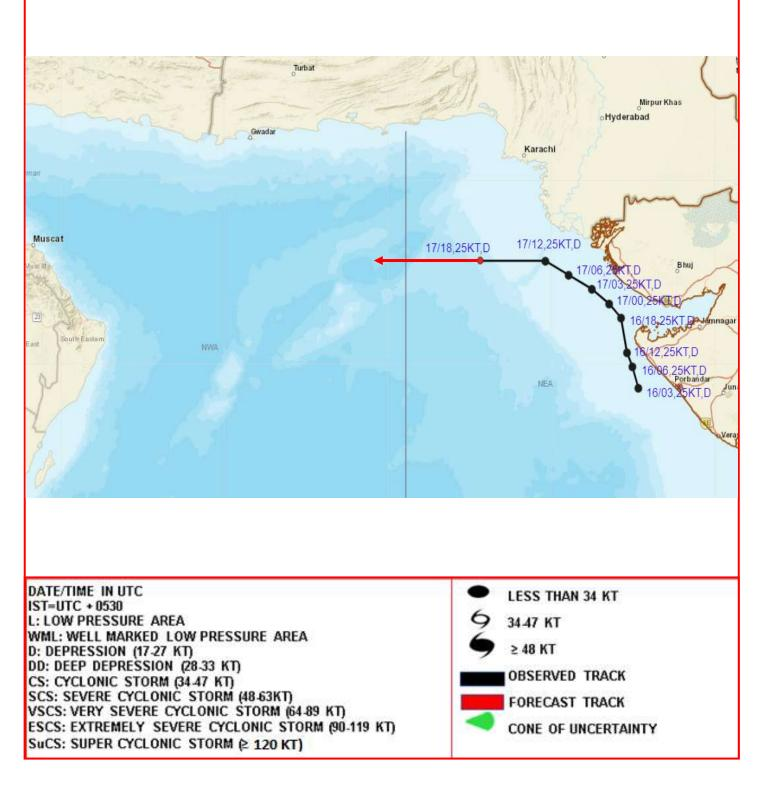
## (Shobhit Katiyar) Scientist C, RSMC, New Delhi

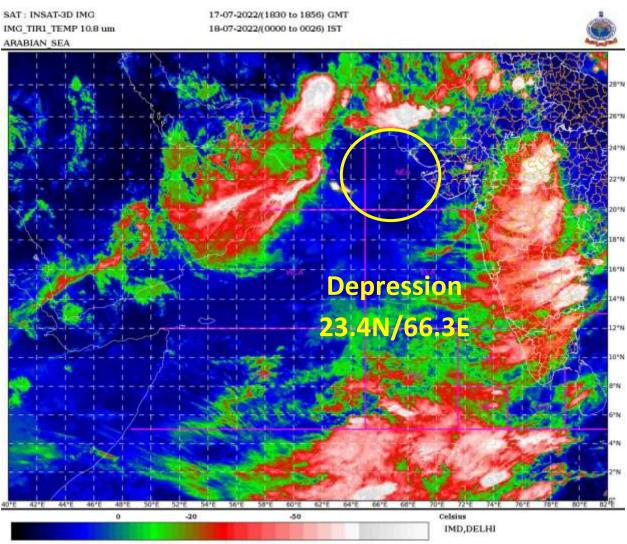
Copy to: ACWC Mumbai/ ACWC Chennai/ CWC Ahmedabad/CWCThiruvananthapuram/Mc Goa/MC Bengalurur

*LEGEND*: Heavy Rainfall: 64.5 to 115.5mm, Very Heavy Rainfall: 115.6 to 204.4mm Most Places: more than 76% of total stations, Isolated Places: Less than 25% of total

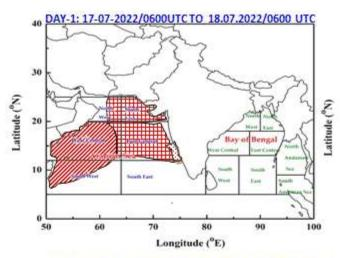


# OBSERVED AND FORECAST TRACK OF DEPRESSION OVER NORTHEAST ARABIAN SEA BASED ON 1800 UTC OF 17<sup>th</sup> JULY 2022.





10 -10 -30 -70



## INDIA METEOROLOGICAL DEPARTMENT FISHERMAN WARNING FOR BAY OF BENGAL AND ARABIAN SEA

40

30

20

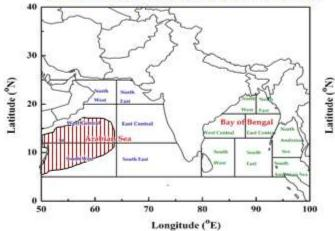
10

Ó

50

60

DAY-3-: 19.07.2022/0600 UTC TO 20.07.2022/0600 UTC



Longitude (°E) DAY-4-: 20.07.2022/0600 UTC TO 21.07.2022/0600 UTC

80

70

DAY-2: 18.07.2022/0600 UTC TO 19.07.2022/0600 UTC

Bay

90

100

